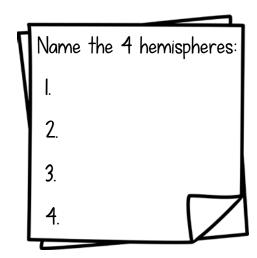

Name:
-------

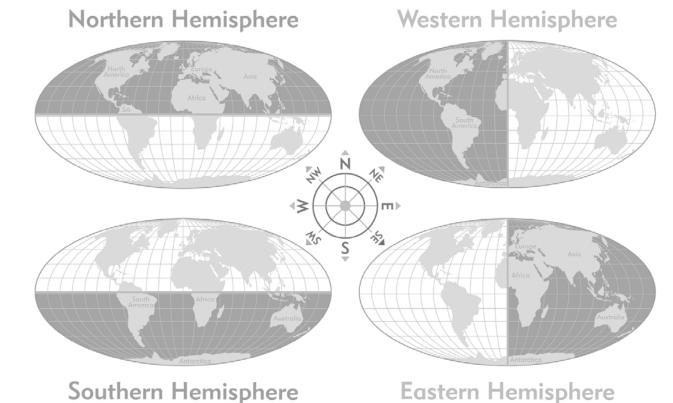
## FOCUS ON: Hemispheres



The equator divides the Northern \$
Southern Hemispheres. Can you trace the equator in red? What is the weather like along the equator?



The prime meridian divides the Western \$ Eastern Hemispheres. Can you trace the prime meridian in green? Name the continents the prime meridian passes through.



Look at the map showing the continents labeled in each hemisphere.

Color the continents in the Northern Hemisphere blue.

Color the continents in the Southern Hemisphere orange.

Color the continents in the Western Hemisphere purple.

Color the continents in the Eastern Hemisphere yellow.

How many hemispheres is each spot on a map in?

## Lines of Latitude & Longitude

	can use them to find where places are on re measured in
or how far .	you are from the equator.
	es of latitude go, think of the rungs of a st like lines of
or how far	you are from the prime meridian.
icing with an	orange!
n. This is where the nat goes all the way arour e the Northern and South	the inside stays in one piece.  f. Hemisphere? emisphere?
	tell us where we are. We de and lines of longitude a